





The Glasgow Walking and Cycling Index 2021 comes at an important time as we refresh our transport strategies to contribute towards tackling inequalities, as part of a

just transition towards a net zero carbon city by 2030.

Active travel is crucial to delivering the decarbonisation of transport, while improving transport choices for all, improving the health outcomes of citizens, and reducing demands on our health services. The report details existing impacts in these areas, but also highlights the potential extent of additional benefits as we increase active journeys.

The inclusion of walking and wheeling in this new report is to be warmly welcomed and aligns with Glasgow's Active Travel Strategy and the Liveable Neighbourhoods Plan, which together demonstrate the step change in Glasgow's commitment to accessible, inclusive active travel provision. The wealth of data and information this report brings together on the current active travel patterns of Glaswegians, as well as the barriers discouraging walking and cycling uptake, strengthens the case for sustained investment to build a city that makes active and sustainable travel the easiest and first choice for everyday journeys.

The report shows there is broad support for reducing speeds and volumes of traffic; the Liveable Neighbourhoods programme focuses on walking, wheeling and cycling to address the detrimental impact car dominance currently has on our residential streets. Glasgow will also continue to roll out School Streets to allow safer, more pleasant journeys to school.

It is evident that Glaswegians want more dedicated cycle lanes in order to feel safe and encourage them to cycle. The proposed City Network aims to achieve this for every community, with a plan to deliver it within the next decade.

Construction of high-quality cycling infrastructure is already being seen across the city, from Connecting Woodside to the East City Way, as well as the continued development of City Deal work including the city centre Avenues and Byres Road. The pandemic required a swift response to ensure safer travel, and Glasgow's temporary Spaces for People cycle lanes will now become permanent, as well as the traffic-free space on Kelvin Way and George Square.

This report gives us increased confidence that there is public support for taking forward these projects and more, on the journey to a resilient, sustainable, liveable city for all.

Andy Waddell Director of City Operations, Neighbourhoods, Regeneration and Sustainability





Contents

- 4 Report summary
- 6 Walking in Glasgow
- 8 Cycling in Glasgow
- 10 Benefits of walking
- 12 Benefits of cycling

- 14 Walking solutions
- 16 Cycling solutions
- 18 Neighbourhood solutions
- 20 Developing Glasgow
- 22 Looking forward

The Walking and Cycling Index

The Walking and Cycling Index (formerly Bike Life) is the biggest assessment of walking and cycling in urban areas in the UK and Ireland. This is the first year walking has been included.

It is delivered by Sustrans in collaboration with 18 cities and urban areas. Each cityⁱ reports on the progress made towards making both walking and cycling more attractive, everyday ways to travel.

The Walking and Cycling Index reports every two years. This is the second report from Glasgow produced in partnership with Glasgow City Council. The data in this report comes from 2021 and includes local walking and cycling data, modelling and an independent survey of 1,303 residents aged 16 or above in Glasgow. The survey was conducted from June to August 2021 following Covid-19 travel restrictions across the UK being lifted. Social research organisation NatCen conducted the survey which is representative of all residents, not just those who walk or cycle.

We have included comparisons to 2018 data where available.

Our thanks to the people of Glasgow who took part in the survey and shared their stories with us.

More details on all Walking and
Cycling Index reports can be found at
www.sustrans.org.uk/walkingcyclingindex



Defining wheeling

We recognise some people, for example wheelchair or mobility scooter users, identify with the term wheeling instead of walking. Therefore we use the terms walking and wheeling together and consider walking and wheeling to include the use of mobility aids and pushchairs.

All walking survey responses within this report include responses from people who wheel. However, please note for graph labels we use walking as a shorthand for walking and wheeling.

Report summary

Glasgow

Populationⁱ

633,120

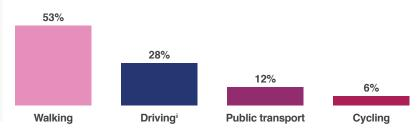


Walking and cycling in Glasgow

During the Covid-19 pandemic, walking and cycling provided people with a safe and convenient choice for getting around Glasgow to reach jobs and essential services.

Covid-19 Analysis, Transport for Scotland, 2021

Residents who travel by the following modes five or more days a week in Glasgow



While new travel patterns are still establishing, walking is by far the most popular travel mode.

53%

of residents walk at least five days a week

20%

of residents cycle at least once a week

Walking, wheeling and cycling participation is not equal

A greater proportion of white people walk, compared to people from ethnic minority groups, while almost three times as many men cycle compared to women. Proportion of residents who walk at least five days a week

39% of people from ethnic minority groups

55% of white people

Proportion of residents who cycle at least once a week

11% of women
31% of menⁱⁱⁱ

Not all residents feel safe and welcome in their neighbourhood

Proportion of residents who think walking safety is good

76% of socio-economic group AB

59% of socio-economic group DE

Proportion of residents who think cycling safety is good

43% of people aged 16-25

35% of people aged 36-45

Socio-economic group is a classification based on occupation maintained by the Market Research Society. Groups A and B are professional and managerial. Groups D and E are semi-skilled and unskilled manual occupations, homemakers and people not in employment.

Proportion of residents who feel welcome and comfortable walking or spending time on the streets of their neighbourhood

62% of disabled people

72% of non-disabled people

Everyone benefits when more people walk, wheel and cycle

Every year, walking and cycling in Glasgow:



1,390 serious long-term health conditions



£438.4 million

in economic benefit for individuals and the region



26,000 tonnes

of greenhouse gas emissions

Walking, wheeling and cycling help to tackle the climate emergency

Every day, walking and cycling in Glasgow takes up to

150,000 cars off the road[™]

However.

86.5 million

journeys up to three miles are driven in Glasgow each year

If **80%** of these journeys were walked or cycled it could save approximately

29,000 tonnes

of greenhouse gas emissions^v

Residents want more funding for walking, wheeling, cycling and public transport

Percentage of residents who would like to see more government spending on:

61% on walking

56% on cycling

74% on public transport

31% on driving

This would help support more liveable neighbourhoods

Among Glasgow residents:

63% support

22% oppose

more cycle tracks along roads, physically separated from traffic and pedestrians 80% support

4% oppose

the creation of more 20-minute neighbourhoods^{vi}

70% support

11% oppose

the creation of more lowtraffic neighbourhoods

64% agree

16% disagree

increasing space for people socialising, walking and cycling on their local high street would improve their local area **79%** agree

5% disagree

more measures to reduce crime and antisocial behaviour on the street or in public spaces would improve their local area **50%** agree

18% disagree

closing streets outside local schools to cars during school drop-off and pick-up times would improve their local area



Walking and wheeling participation

Walking and wheeling are good for our health and wellbeing, also having a positive impact on the environment and protecting our climate.

Walking and wheeling are an efficient use of the space in our streets, helping take the pressure off the transport network and enabling more people to access our city and local town centres.

96%

of all residents walk

53%

of residents walk at least five days a week

Proportion of residents who walk or wheel at least five days a week

Genderⁱ Age 48% of women 64% of people aged 16-25 **58%** of men **55%** of people aged 26–35 47% of people aged 36-45 **Ethnicity 49%** of people aged 46–55 39% of people from ethnic minority groups **50%** of people aged 56–65 55% of white people 49% of people aged 66+ Sexuality **Disability** 68% of LGBQ+ people 50% of disabled people 51% of heterosexual people 55% of non-disabled people

Socio-economic groupⁱⁱ

55% of AB
58% of C1
40% of C2
47% of DE

ii. Socio-economic group is a classification based on occupation maintained by the Market Research Society. Groups A and B are professional and managerial. Group C1 is supervisory/ clerical and students. Group C2 is skilled manual. Groups D and E are semi-skilled and unskilled manual occupations, homemakers and people not in employment.

Walking and wheeling safety and satisfaction

Important differences exist in how safe people feel when walking or wheeling. Safety includes both road and personal safety.

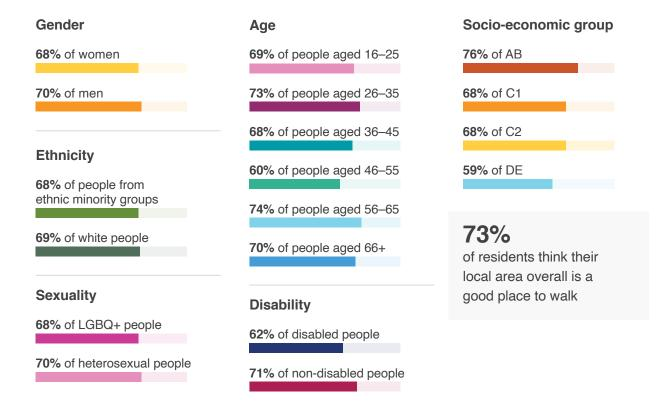
69%

of residents think the level of safety for walking is good

51%

of residents think the level of safety for children walking is good

Proportion of residents who think walking or wheeling safety in their local area is good



Edna, walker



I moved to Glasgow from Ghana in 2015 to study, and walking has become a huge part of my daily life. It is my primary means of 'transport' and main form of exercise.

I walk everywhere, to campus, church, work and to meet friends. Luckily, all these places are about 15–50 minute walking distance.

I also love occasional walking adventures and some can last hours, especially when I want to discover Glasgow's many parks.

The city is easy to get around and people are happy to give me directions when I get lost.

Walking gets me where I need to be, stimulates my mind with all sorts of interesting ideas and fills my lungs with good fresh air.



Cycling participation

Recent developments in cycling infrastructure provision in Glasgow have seen participation and mode share rates increase, but participation is still relatively low with only **20%** of people cycling regularly.

Barriers to cycling remain very real for large sectors of Glasgow's residents and can be far more pronounced for some people.

41%

of all residents cycle

20%

of all residents cycle at least once a week

Proportion of residents who cycle at least once a week

Gender Age 20% of people aged 16-25 11% of women **31%** of men 28% of people aged 26-35 23% of people aged 36-45 **Ethnicity** 23% of people aged 46-55 20% of people from ethnic minority groups **14%** of people aged 56–65 21% of white people 8% of people aged 66+ Sexuality **Disability** 21% of LGBQ+ people 15% of disabled people

23% of non-disabled people

24% of AB 23% of C1 14% of C2 13% of DE

20% of heterosexual people

Cycling safety and satisfaction

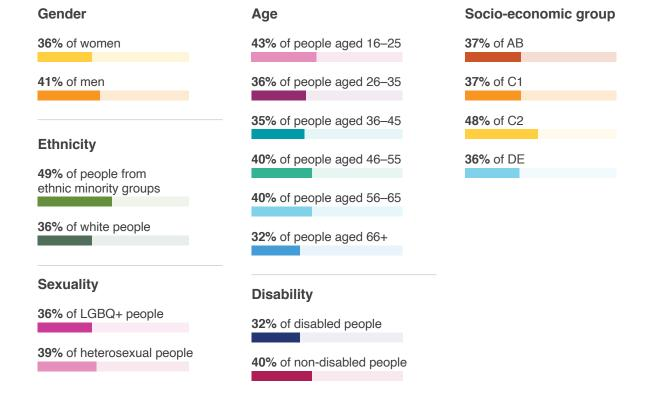
38%

of all residents think the level of safety for cycling in their local area is good 30%

of all residents think the level of safety for children cycling is good 42%

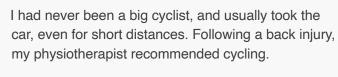
of all residents think their local area overall is a good place to cycle

Proportion of residents who think cycling safety in their local area is good



Steve, cycle commuter

6677



I was a little hesitant at first, but when I saw how well used the new South City Way is I gave it a go and now I cycle most days.

It's great to see the new cycling lanes popping up around Glasgow. The new infrastructure gave me the confidence to start cycling in Glasgow, and I now cycle every day.

The next step is to make sure that cycling opportunities are for the many and not the few.



The large numbers of walking and wheeling trips in Glasgow produce important health, economic and environmental benefits for everyone.

Glasgow residents walk or wheel 33 times around the world every day

276.6 million

walking and wheeling trips were made in Glasgow in the past year, which adds up to

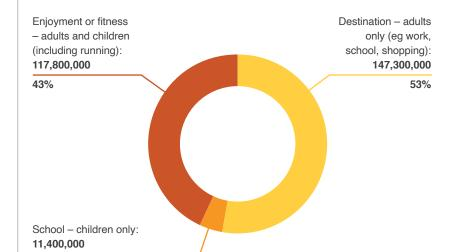
303.2 million miles

= **830,000 miles** a day.

This equates to each resident spending

6 days

walking or wheeling continuously in the past year.



Annual walking and wheeling trips by purposeⁱ

Walking and wheeling benefit residents and the local economy in the region

4%

In Glasgow, the net annual economic benefit for individuals and society from all walking and wheeling trips is

£357.7 million

Of this total.

£15.3 million

is from people with a car choosing to walk or wheel for transport in the past year.

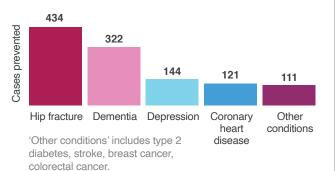
26p

net benefit from each mile walked or wheeled instead of driven



These figures are based upon monetising the costs and benefits of driving and walking. This includes travel time, vehicle operating costs, medical costs, work absenteeism, congestion, infrastructure, local air quality, noise, greenhouse gases and taxation.

Walking in Glasgow prevents 1,132 serious long-term health conditions each year



Saving the NHS in Glasgow

£7.5 million per year



equivalent to the cost of

250,000 GP appointments

Based on applying Glasgow data to the Sport England MOVES tool which calculates the return on investment for health of sport and physical activity.

In Glasgow the physical activity benefits of walking

prevent 370 early deaths annually

which is valued at

£1.2 billion[®]

Please note wheelchair and mobility scooter trips are modelled as walking trips for the purposes of the MOVES and HEAT models.

People walking and wheeling more instead of driving improves air quality, saving annually:

$49,000 \text{ kg of NO}_{x}$

6,700 kg of particulates

 $(PM_{10} \text{ and } PM_{2.5})$

47% of residents agree the air is clean in their local area

Walking and wheeling in Glasgow help mitigate our climate crisis

16,000 tonnes

of greenhouse gas emissions (carbon dioxide, methane and nitrous oxide) saved annually by walking or wheeling instead of driving, equivalent to the carbon footprint of

21,000 people taking flights

from Glasgow to New York

Transport within Scotland now accounts for 25% of Scotland's greenhouse gas emissions, of which the main sources are the use of petrol and diesel in road transport.

Between 1990 and 2019, transport emissions went down by **11.3%**, while overall emissions went down by **52%**.

Calculated using the Greenhouse Gas Account, which has replaced the previous method in Scotland. Scotlish Government: Scotlish Greenhouse Gas Statistics 1990 to 2019.

Walking and wheeling keep Glasgow moving

Studies show walking or cycling frees up road space in comparison to driving.ⁱⁱⁱ This helps to keep Glasgow moving for all road users.

130,000 return walking trips

are made daily in Glasgow by people that could have used a car.

iii. Litman, 2021. Evaluating Transportation Land Use Impacts. Based upon Eric Bruun and Vuchic, 1995. The Time-Area Concept. If these cars were all in a traffic jam it would tail back

388 miles

equivalent to the distance from Glasgow to Cardiff.



Glasgow residents cycle 11 times around the world every day

Cycling is a hugely efficient way to travel, and can often be quicker than travelling by car.

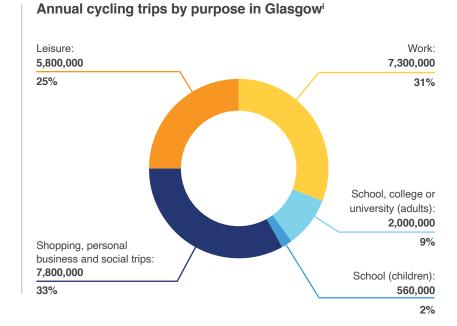
23.5 million cycling trips

were made in Glasgow in the past year.

This adds up to

103.1 million miles

= 280,000 miles a day.



Cycling benefits residents and the local economy in the region

In Glasgow, the net annual economic benefit for individuals and society from all cycling trips is

£80.7 million

Of this total,

£40.7 million

is from people with a car choosing to cycle for transport in the past year.

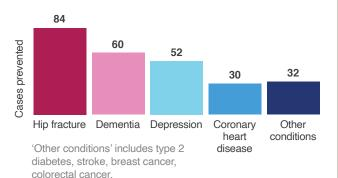
£1.15

net benefit from each mile cycled instead of driven



These figures are based upon monetising the costs and benefits of driving and cycling. This includes travel time, vehicle operating costs, medical costs, work absenteeism, congestion, infrastructure, local air quality, noise, greenhouse gases and taxation.

Cycling in Glasgow prevents 258 serious long-term health conditions each year



Saving the NHS in Glasgow

£1.7 million per year



equivalent to the cost of

58,000 GP appointments

Based on applying Glasgow data to the Sport England MOVES tool which calculates the return on investment for health of sport and physical activity.

In Glasgow the physical activity benefits of cycling

prevent 41 early deaths annually

which is valued at

£135 million[®]

People cycling more instead of driving improves air quality, saving annually:

19,000 kg of NO_x and

2,800 kg of particulates

 $(PM_{10} \text{ and } PM_{2.5})$

47% of residents agree the air is clean in their local area

Cycling in Glasgow helps mitigate our climate crisis

9,800 tonnes

of greenhouse gas emissions (carbon dioxide, methane and nitrous oxide) saved annually by cycling instead of driving, equivalent to the carbon footprint of

13,000 people taking flights

from Glasgow to New York



Transport within Scotland now accounts for **25%** of Scotland's greenhouse gas emissions, of which the main sources are the use of petrol and diesel in road transport.

Between 1990 and 2019, transport emissions went down by 11.3%, while overall emissions went down by 52%.

Calculated using the Greenhouse Gas Account, which has replaced the previous method in Scotland. Scotlish Government: Scotlish Greenhouse Gas Statistics 1990 to 2019.

Cycling keeps Glasgow moving

Studies show walking or cycling frees up road space in comparison to driving.^{III} This helps to keep Glasgow moving for all road users.

16,000 return cycling trips

are made daily in Glasgow by people that could have used a car.

iii. Litman, 2021. Evaluating Transportation Land Use Impacts. Based upon Eric Bruun and Vuchic, 1995. The Time-Area Concept.

If these cars were all in a traffic jam it would tail back

47 miles





Residents want more services and amenities within walking and wheeling distance

Ideally, walking should be the most attractive transport option for the vast majority of short journeys. A city can support this by ensuring many of the things people need are found near to where people live. The walking environment should be safe, comfortable, welcoming and attractive.

Neighbourhoods where many facilities can be reached on foot are known as 20-minute neighbourhoods. You can walk from your home to many of the things you need on a regular basis and back again within 20 minutes. This equates to around 800m each way.

What percentage of residents would find more local amenities and services useful to help them walk or wheel more?

81% More shops and everyday services, such as banks and post offices, close to your home

76%More government services, such as doctors surgeries and schools, close

to your home

84%More parks or green spaces close to your home

82% More things to see and do close to your home, eg cafés or entertainment

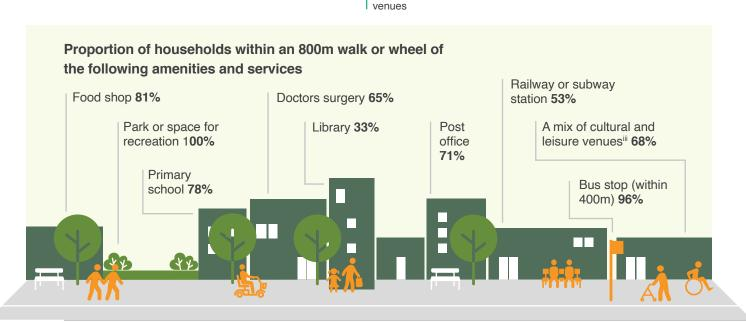
73%

of Glasgow households are in neighbourhoods of at least 40 dwellings per hectare. These are or can become 20-minute neighbourhoods.

Lower density neighbourhoods have too few people to make much local business or public transport viable.ⁱⁱ

63%

agree they can easily get to many places they need to visit without having to drive



- i. Ministry of Housing, Communities and Local Government, 2021, National Model Design Code.
- ii. Sustrans, 2017. Linking Active Travel and Public Transport to Housing Growth and Planning.
- iii. A minimum of three distinct types of cultural and leisure venues, eg cafés, pubs, bingo halls, cinemas, museums.

Residents want better streets

There are many ways to make our streets and neighbourhoods safe, welcoming and comfortable for everyone to walk in.

What percentage of residents think that these changes would help them walk or wheel more?

71% 74% 83% 75% 70% 75% Wider More frequent Nicer places Better Fewer cars Less fear pavements along streets accessibility, eg of crime or road crossings, parked on the with reduced to stop and level surfaces. pavement antisocial wait times rest, eg more dropped kerbs behaviour in benches, trees at crossing your area and shelters points In Glasgow: **79%** of residents agree more 67% of A and B roads have On all roads making up junctions, 3% of those a pavement width greater measures to reduce crime than 3miv with traffic lights for cars and antisocial behaviour on have no red and green 81% of C and unclassified the street or in public spaces man for pedestrians roads have a pavement width would improve their local area greater than 2m

Hailey Maxwell, keen walker

6677

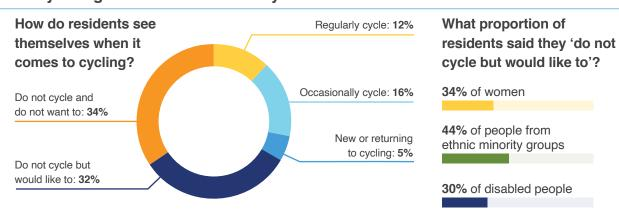
As a chronic pedestrian, I think that Glasgow is a fantastic city to walk in. I can't drive and because Glasgow is a small city, getting around on foot is very easy and a more pleasurable experience than sitting in traffic in a car.

I like architecture, history and feeling part of the city. Glasgow has such special pieces of heritage and public space that so many people don't notice or get to enjoy because they are always driving. I feel lucky to get to wander around in such an interesting and beautiful place - especially the older corner of the city centre. My favourite place to walk around is the stretch beyond Glasgow Cross - High St, Glasgow Necropolis, the Barras, the People's Palace, the Trongate and Saltmarket.

The unique and special character of the city centre lives most strongly in these areas. I am so sorry each time a little section of this district disappears or becomes closed off to the public. Without these areas, Glasgow would be like every other city and there would be nothing to explore.



Many Glasgow residents want to cycle



Residents want improved cycling infrastructure

What percentage of residents would be helped to cycle more by better facilities?

71%

More traffic-free cycle routes away from roads, eg through parks or along waterways

66%

More cycle tracks along roads that are physically separated from traffic and pedestrians

69%

More signposted local cycle routes along quieter streets

67%

Better links with public transport (eg secure cycle parking at train stations)

Glasgow has **634** cycle parking spaces across all **73** railway stationsⁱ and **10** cycle parking spaces at the **1** bus stationⁱⁱ

Glasgow has:

100 miles

of traffic-free cycle routes away from the road 28 miles in 2018

8 miles

of cycle tracks physically separated from traffic and pedestrians^{iv} 5 miles in 2018

19 miles

of signposted routes along quieter streets

22%

of households are within 125m of these routes



63%

of residents support building more cycle tracks physically separated from traffic and pedestrians, even when this would mean less room for other road traffic



Residents want more support to cycle

What percentage of residents think that these kinds of support would help them cycle more?

47%

Cycling training courses and organised social rides

57%

Access to a bicycle

36%

Access to a cargo cycle (with space to carry children or shopping)

56%

Access or improvements to a city cycle sharing scheme 60%

Access to secure cycle storage at or near home

46%

Access to an electric cycle

28%

Access to an adapted cycle, eg a tricycle or handcycle

Glasgow cycle share scheme

996

shared cycles

86

cycle share stations

379,937

annual trips

Reported cycle thefts

There were **1,462** reported cycle thefts in Glasgow in 2020/21.

1,075 in 2019/20

For every **172** people who own an adult cycle in Glasgow, there was **1** reported cycle theft in the past year.

Cycle access

47%

of residents have access to an adult pedal cycle

34%

of households are within 800m of a cycle shopvi

There is a public cycle parking space for every **64** people who cycle in Glasgow.



6677

Rosie Trevill, local cyclist

I don't drive but instead spend most of my time getting between places in Glasgow by bike, walking or on the train. I enjoy cycling and how much quicker it is to get around than by public transport. It's also great exercise and allows you to spend more time outdoors.

I like that Glasgow is a good city overall for walking and cycling but I think infrastructure has got a while to go before we can live in a city where active travel is the norm for everyone.

I live in the Southside, so I regularly use the South City Way to get into town or the East End but much of the city doesn't have active travel infrastructure like this.

We all need to be travelling more sustainably and as much as I'd like to encourage everyone to do so, it won't be possible until there is substantial change in the infrastructure.



All residents should feel welcome in their neighbourhood

Proportion of residents that feel welcome and comfortable walking, wheeling or spending time on the streets of their neighbourhood

69% of residents

70% of women

69% of men

70% of white people

70% of white people

70% of socio-economic group DE

72% of non-disabled people

70% of heterosexual people

75% of socio-economic group AB

The dominance of motor vehicles can discourage walking, wheeling and cycling

Only 27% of residents think that their streets are not dominated by moving or parked motor vehicles.

Residents would find fewer motor vehicles on their streets useful to:

66% Walk more

64% Cycle more

Unclassified roads are not designed to carry through-traffic, but in Glasgow 27% of their total length has nothing to prevent it. This can result in rat-running.

58% agree that restricting through-traffic on local residential streets would make their area a better place.

13% of Glasgow's streets have 20mph speed limits.ⁱⁱ

Residents would find more streets with 20mph speed limits useful to:

60% Walk more

59% Cycle more

Residents want local streets to be better spaces for people to spend time in

64%

agree increasing space for people socialising, walking and cycling on their local high street would improve their local area

51%

agree they regularly chat to their neighbours, more than just to say hello

70%

support low-traffic neighbourhoods

Romy, heritage group leader





Thistles & Dandelions is a heritage project aimed at facilitating better access to heritage for Black, Asian, ethnic minority, asylum-seeking, refugee and migrant women in Glasgow. One part of the project is creating our own heritage trail co-produced with our group. As lockdown restrictions lifted, we have been meeting to go on heritage walks and it has been a great way to learn about the city and move through it.

For many members of our group this was the first time they had been in certain areas of the city, and it was an opportunity to learn about these unfamiliar spaces.

Some of our group struggle with social isolation and so the community and conversation the walks brought has been great. Meeting with a friendly walking group allowed them to feel more comfortable moving around the city.

As walking is free it makes for a great group activity. People in the group include a mix of ages, pregnant people, and parents with young children, so we make sure to adjust the pace and select areas with seating for rest breaks.

Neighbourhoods must be designed with children in mind

Neighbourhoods should be places for children to thrive: to grow up in, live their lives in and grow old in. Increasing independence, providing space to play and socialise, and improving the journey to school are all important.

If we design neighbourhoods with children in mind they will then work better for everyone else too.

12 years old

average age when people living with children would let them walk or cycle independently in their neighbourhood.

Over **80%** of seven-yearolds in Germany are allowed to go alone to places within walking distance, other than school (parents' responses).ⁱⁱⁱ **51%** of residents agree there is space for children to socialise and play

92% of households are within 800m of a children's playground

Among Glasgow residents:

50% agree

18% disagree

closing streets outside local schools to cars during dropoff and pick-up times would improve their local area

These kind of closures are known as 'School Streets'.

6

permanent School Streets schemes exist in Glasgowiv





Walking and Cycling Index Glasgow highlights Glasgow City Council's (GCC) vision and commitment in supporting a crucial shift to walking, wheeling and cycling.

The Covid-19 pandemic demonstrated the latent demand within the city for everyday active travel journeys. Scottish Government Spaces for People funding enabled the council to quickly respond to the needs of its citizens, installing around 25 miles of pop-up cycle lanes, implementing over 30 School Streets schemes, as well as other measures to aid safe movement around the city by walking, wheeling and cycling. Having proved immensely popular, over the coming months many of these temporary measures will become permanent.

Learning from these early schemes, the Spaces for People concept has been developed to progress the City Network; here resources are focused on interaction areas such as junctions and crossings, with high quality quickinstallation materials used to form the links between.

Meanwhile, construction on major city projects such as the South City Way, East City Way, the area-wide Connecting Woodside project and the landmark active travel Sighthill Bridge, among many others across the city, have been continuing at pace after encountering temporary set-backs early in the pandemic.

Although there is still much to do, significant progress with building our active travel network has been made, and Glasgow is already well on its way to creating a connected, accessible and people-friendly city.

6677

Temporary School Street closures had a significant impact on travel to and from school with around 40% of active travellers reporting an increase, and almost 40% of car users reporting a decrease.





Creating people-friendly streets and freeing up pedestrian space in dense residential neighbourhoods was a priority during the Covid-19 pandemic.

The first measure implemented by GCC, supported by the Spaces for People scheme, was to fully close Kelvin Way to vehicle traffic, creating space for people to physically distance while exercising or travelling in the Kelvingrove Park area.

A later redesign allows vehicle access to the re-opened Kelvingrove Art Gallery and Museum. This short section is characterised by attractive recycled wood planters defining separate cycle and walking paths, while the remainder of the road remains completely open to people walking and wheeling.

This beautiful tree-lined road in the heart of the city is now established as a safe and open space for children's play as well as walking, wheeling and cycling. It highlights how pleasant neighbourhoods with reduced traffic pollution and noise can feel as we go about our everyday journeys.



Garscube Road (Connecting Woodside)

This is the first major infrastructure in the £8 million Connecting Woodside active travel project, and was completed in 2021. The 1.3km segregated cycle route along Garscube Road – accompanied by improved footways, new pedestrian crossings, and public realm additions – established a key connection for walkers, wheelers and cyclists between the city centre and the Forth and Clyde Canal path.

Connecting Woodside aims to create a network of cycle and walking routes, integrated with improvements to public spaces and other measures which together prioritise active and sustainable transport in the area.

The project forms a pivotal connection with many other key strategic schemes in the city. Garscube Road's northern extent links to the Hamiltonhill Claypits Local Nature Reserve and connects isolated communities both sides of the canal. Its south extent links to the city centre and the Sauchiehall Street Avenue, to the east connecting to the Sighthill and Port Dundas regeneration areas.



Glasgow is Scotland's largest local authority and home to a diverse, engaged and growing population. To improve health and wellbeing, the economy and connectivity, and respond to the climate crisis, the city has set ambitious commitments to achieve net zero carbon emissions, at least a 30% reduction in car kilometres travelled and a 'Vision Zero' road safety target - all by **2030**.

The new Active Travel Strategy and the Liveable
Neighbourhoods Plan respond by detailing how safer,
calmer streets and healthier neighbourhoods will be
enabled as part of the transition to a low-carbon and
resilient city, with both working in tandem to reduce the
city's dependency on cars by making active and sustainable
transport the first choice for everyday journeys.

Active Travel Strategy

Glasgow's Active Travel Strategy 2022-2031 (ATS) represents a step change in how we will move around the city and will tackle the many barriers to active travel that citizens face.

The strategy's three themes provide the focus for Glasgow to achieve this: Connectivity, people and place details the rebalancing of our street environments to enable active travel, and is facilitated through development of the City and Neighbourhood networks; Unlocking change supports new active travel journeys by delivering on training and education, particularly for young people and others currently under-represented in walking and cycling, and; Thinking differently motivates and sustains new active travel behaviours through targeted communications and inspiring community safe street events.

City Network

The City Network is a key output from the ATS, supporting a crucial shift in the movement of people and goods around the city. Deliverable by 2031, the network will add around 6677

Active travel infrastructure and public spaces must provide everyone with easy access, at all times of day, to public transport, local services and their community, so that nobody feels disconnected. 270km of high-quality, protected infrastructure along Glasgow's road network to create a dense, 24-hour functional network. The aim is for the City Network to be within 400m of every school and no more than 800m from every home.

Liveable Neighbourhoods Plan

The **Liveable Neighbourhoods Plan** (LNP) 10-year area-based programme draws on the 20-minute neighbourhood concept but has been developed to respond directly to Glasgow's particular conditions and opportunities to improve quality of life in the city's urban areas. The LNP approach prioritises people moving on foot, by cycle and public transport to meet the majority of their daily needs, and the creation of a network of safe, inclusive and attractive neighbourhoods, designed with local communities, for the benefit of all.

Vision Zero

Central to the ATS and LNP is Vision Zero, as set out in **Glasgow's Road Safety Plan 2030**, for: "nobody being killed or seriously injured on our roads, streets, cycle ways and footpaths by 2030". Utilising the safe systems approach, a citywide mandatory speed limit, combined with segregation and prioritisation for vulnerable road users, are some of the priorities in managing Glasgow's road system for Vision Zero.

Rabaha Arshad, new cyclist

6677

Until recently, my only cycling experience was riding a tricycle as a child. I remember nagging my mum for one but I never learned how to cycle a bike.

When I was quarantining after travelling, people-watching kept me occupied and I found myself looking forward to the arrival of a woman who cycled past most days.

I discovered that Bike for Good were offering cycling lessons for complete beginners which was great! Having not cycled before, even walking the bike to the park was a new experience. My instructor helped me pedal a few times, then the magic happened. Suddenly I was cycling on my own down Kelvin Way.

Since then, I haven't stopped cycling. It's brought structure to my days because it's motivated me to get my work done so that I can go out and practice. It's helped me form friendships; there are so many people who cycle it's like there's a secret cycling society!

As I'm gaining confidence with my cycling, my goals are ever-evolving. I'm really grateful to Bike for Good for supporting me on my cycling journey and I hope that they continue to help others in the community.

Notes on methodology:

The attitudinal survey was conducted from June to August 2021 by independent social research organisation NatCen.

The survey is representative of all Glasgow residents, not just those who walk or cycle.

All other data is sourced from our city partners, national data sets or modelled and calculated by Sustrans.

Trip estimates use a model developed by Sustrans. When comparing to other travel surveys, some variation may exist in the proportion of journeys cycled by journey purpose.

Rounding has been used throughout the report. In many cases we have rounded to the nearest whole number. Rounding is avoided where this may cause confusion, for example with modelled estimates shown in the summary and benefits sections.

More information and a detailed methodology are available at www.sustrans.org.uk/walkingcyclingindex

Sustrans is the charity making it easier for people to walk and cycle.

We connect people and places, create liveable neighbourhoods, transform the school run and deliver a happier, healthier commute. Join us on our journey. www.sustrans.org.uk

Sustrans is a registered charity in the UK No. 326550 (England and Wales) SC039263 (Scotland)

- © Sustrans May 2022
- © Photos: Glasgow City Council (page 2 headshot). Jan Boyd/Glasgow City Council (page 21 top). All other photos: Brian Sweeney.

Thanks to Open Route Service for their support with their isochrone plugin in QGIS.









Printed with 100% renewable energy using an alcohol-free process and vegetable-based inks

Walking and Cycling Index Glasgow has been funded by Transport Scotland. The project is co-ordinated by Sustrans.





